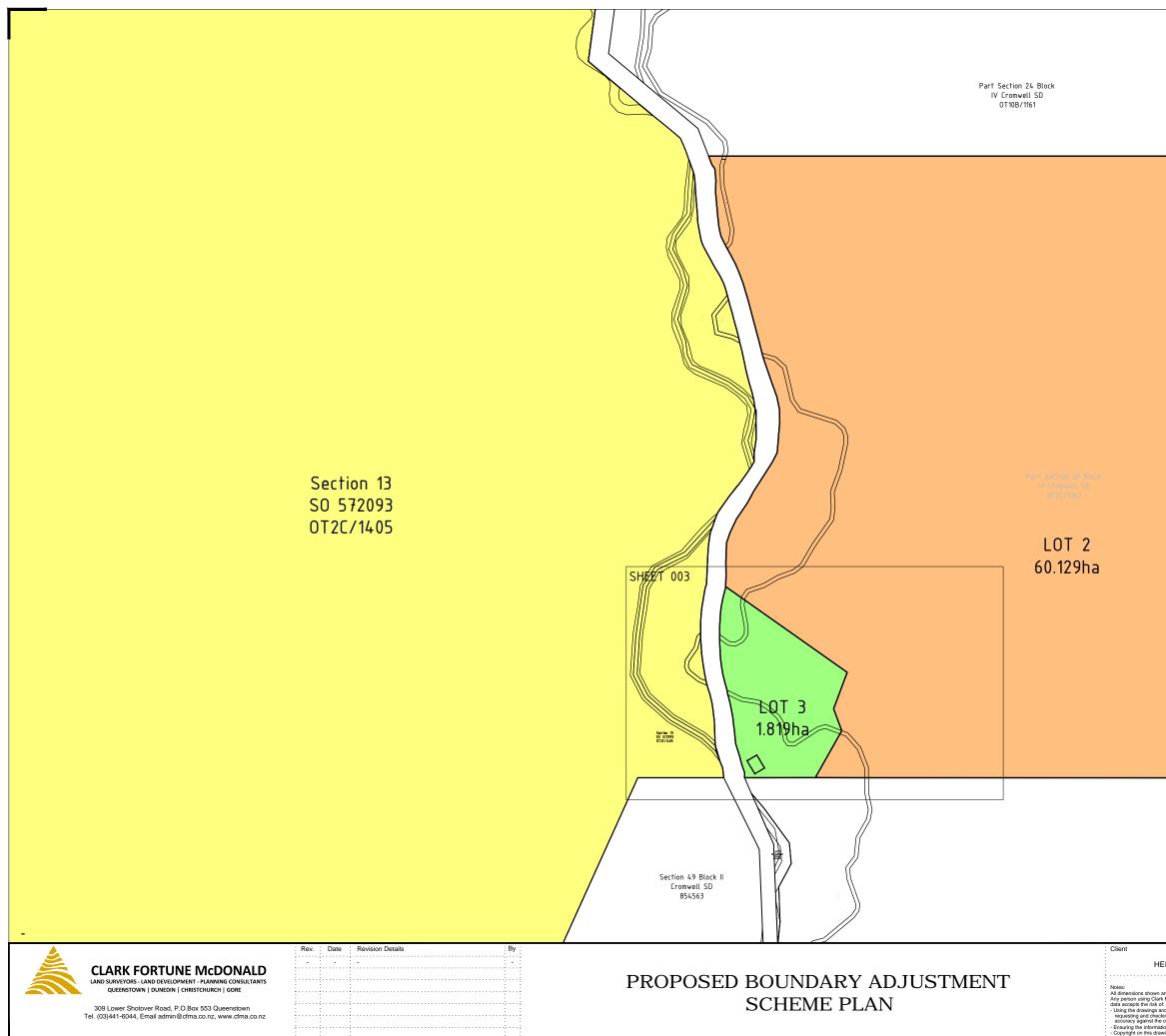


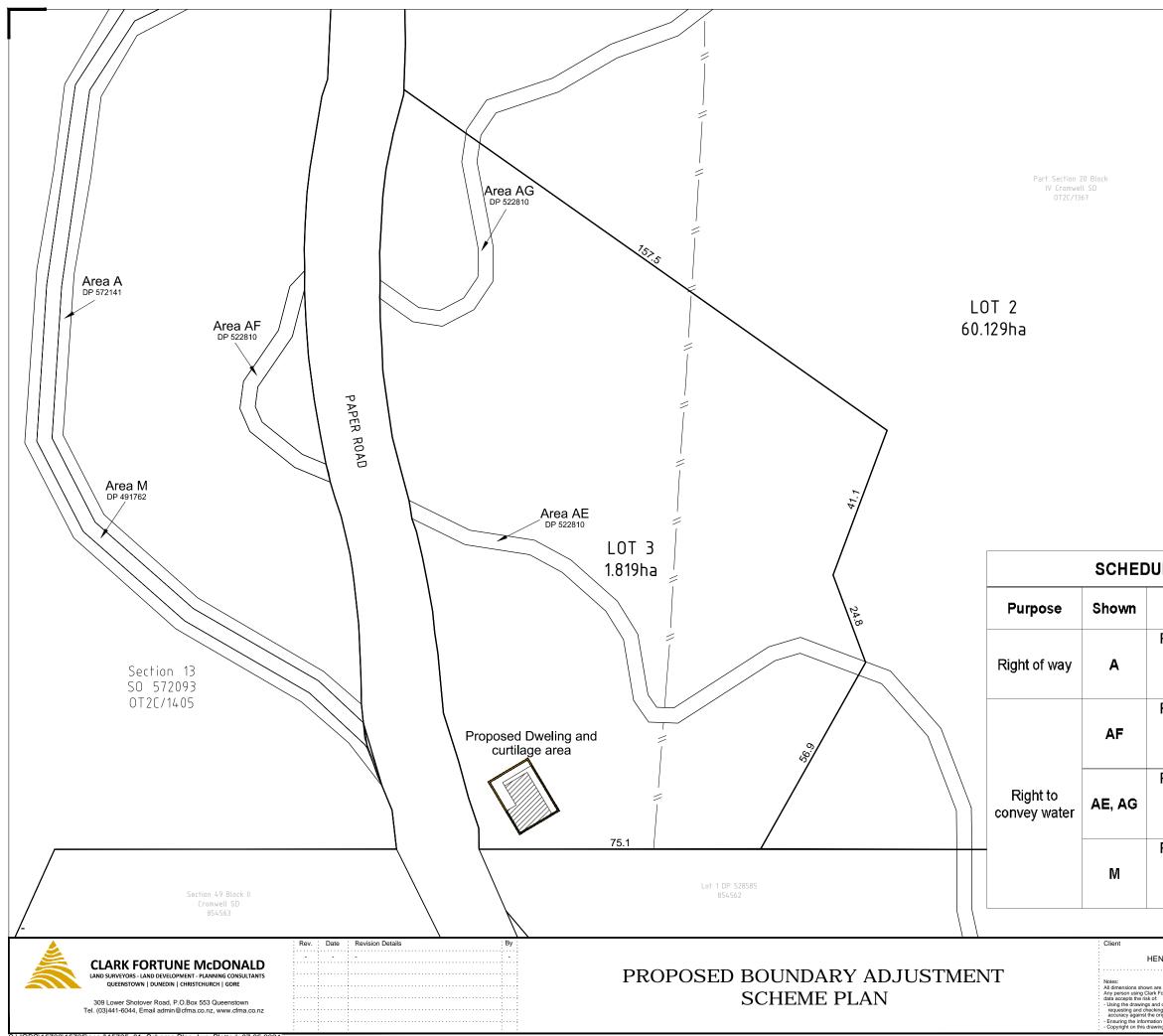
ENSMAN, GRANT	Surveyed	Date - Date	Job No. 15705 Scale
are in meters unless shown otherwise. K Fortune McDonald drawings and other and other data in electronic form without king them for or original hard copy versions. tion is the most recent issue. wing is reserved.	Drawn SL Checked	Date 05.09.22 Date -	Scale 1:12500 @ A1   1:25000 @ A3   Datum & Level   LINDIS PEAK   2000





## Amalgamation Condition: That lot 3 hereon is to be held in the same record of title as Section 13 SO 572093

	: Surveyed	Date	: Job No.	Drawing No.
NSMAN, GRANT	-	-	15705	01 Sheet 002
	Drawn	Date	Scale 1.	2000 @ A1
re in meters unless shown otherwise. Fortune McDonald drawings and other	SL	05.09.22	•	4000 @ A1
nd other data in electronic form without ing them for original hard copy versions. on is the most recent issue. ving is reserved.	Checked -	Date -	Datum & Level LINDIS PEAK 2000	Rev.



S:\JOBS\15700\15705\acad\15705\_01\_Scheme Plan.dwg Plotted: 07.05.2024

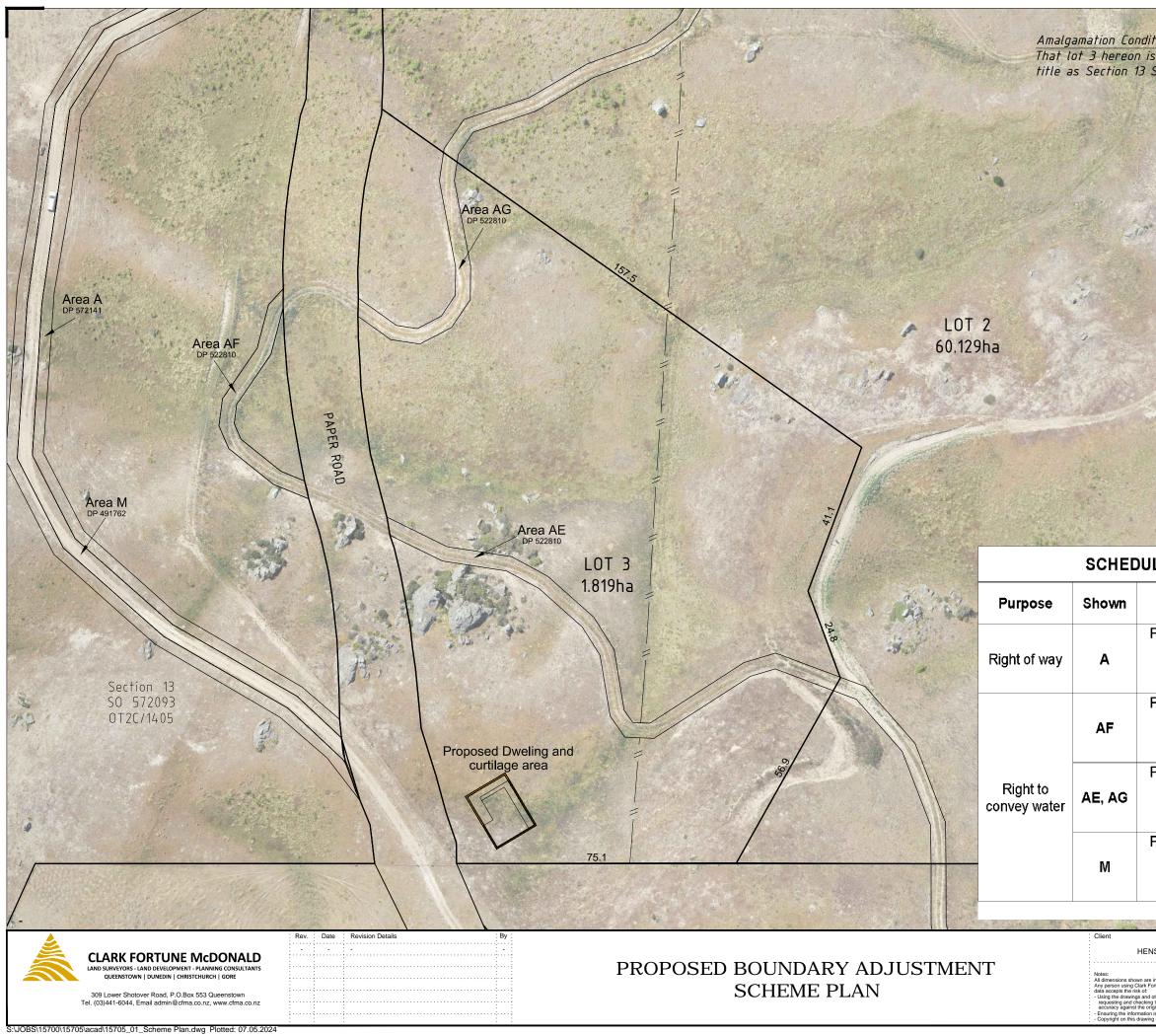


That lot 3 hereon is to be held in the same record of title as Section 13 SO 572093

## SCHEDULE OF EXISTING EASEMENTS

Burdened Land	Benefited Land	Instrument
Part Section 20 Block IV Cromwell SD (OT2C/1405)	Section 24 Block IV Cromwell SD	EI 11115160.2
Part Section 20 Block IV Cromwell SD (OT2C/1405) Part Section 20 Block IV Cromwell SD (OT2C/1367)	Lots 1 & 2 DP 490222	El 11115160.2 El 11549062.1
Part Section 20 Block IV Cromwell SD (OT2C/1405)		– El 11326910.1 El 11549062.1

	Surveyed	Date	Job No.	Drawing No.
NSMAN, GRANT	-	-	15705	01 Sheet 003
	Drawn	Date	Scale	:500 @ A1
re in meters unless shown otherwise.	C1	05.09.22		.500 @ AT
Fortune McDonald drawings and other	SL	05.09.22	1:	1000 @ A3
d other data in electronic form without	Checked	Date	Datum & Level	Rev.
ing them for original hard copy versions.			LINDIS PEAK	
on is the most recent issue. ing is reserved.	-	-	2000	



Amalgamation Condition: That lot 3 hereon is to be held in the same record title as Section 13 SO 572093

LE	OF	EXISTING	EASEMENTS
	•		

Burdened Land	Benefited Land	Instrument	
Part Section 20 Block IV Cromwell SD (OT2C/1405)	Section 24 Block IV Cromwell SD	EI 11115160.2	
Part Section 20 Block IV Cromwell SD (OT2C/1405) Part Section 20 Block IV Cromwell SD (OT2C/1367)	Lots 1 & 2 DP 490222	El 11115160.2 El 11549062.1	
Part Section 20 Block IV Cromwell SD (OT2C/1405)		El 11326910.1 El 11549062.1	
NSMAN, GRANT	Surveyed Date	Job No. Drawing No. 15705 01 Sheet 004	

			: SI	heet 004
	Drawn	Date	Scale 1:5	00 @ A1
re in meters unless shown otherwise. Fortune McDonald drawings and other	SL	05.09.22	1:100	00 @ A3
d other data in electronic form without ing them for original hard copy versions.	Checked	Date	Datum & Level LINDIS PEAK	Rev.
on is the most recent issue. ring is reserved.	-	-	2000	-